#### From A46 Newark

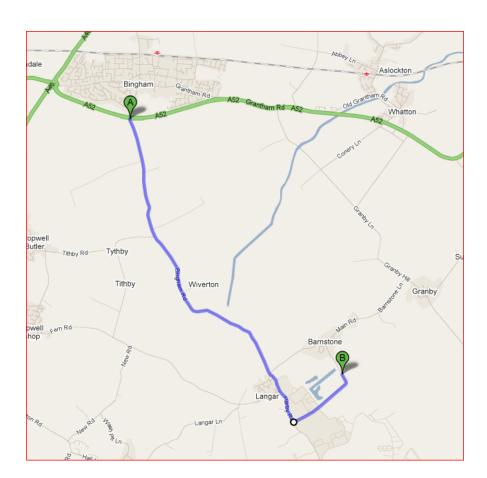
**From Newark** take the A46 to Bingham and exit at the Saxondale Roundabout, follow the signs A52 towards Grantham. After 3/4 mile, turn right across the dual carriage way towards Langar.

Follow the country road to Langar.

As you leave Langar, turn left onto Coach Gap Lane, towards the Wildflower Farm.

Follow the road past the buildings for just over ½ mile, and follow the road to the left. **Beware of the speed bumps** 

Belvoir Archers shooting field will be on your left just before Lafarge Cement Works.



THERE IS NO ACCESS TO BELVOIR ARCHERS FROM BARNSTONE VIA WORKS LANE.

#### From A52 Grantham

Take the A52 towards Nottingham. Go past Bottesford. The A52 will then go into a 40MPH zone in Elton. Turn left roughly opposite the Pub/Indian Resteraunt. Go through the village towards Sutton Cum Granby.

Go Straight over the cross roads, through Sutton Cum Granby and onwards to Granby.

At the Cross roads in Granby, turn right. As you leave the village, you will go down hill, turn left at the bottom towards Barnstone and Langar.

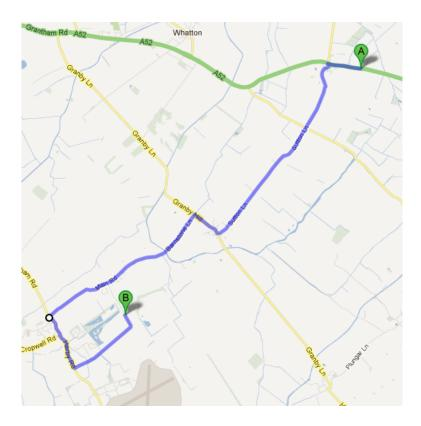
Go through Langar village, do not turn down Works Lane (this is where your satnav will take you, but Lafarge has asked us to keep traffic away from their works where large lorries are loading and turning 7 days a week).

You will leave Barnstone, and come to the cross roads at Langar, turn left.

As you leave Langar, turn left onto Coach Gap Lane, towards the Wildflower Farm.

Follow the road past the buildings for just over ½ mile, and follow the road to the left. **Beware of the speed bumps** 

Belvoir Archers shooting field will be on your left just before Lafarge Cement Works.



THERE IS NO ACCESS TO BELVOIR ARCHERS FROM BARNSTONE VIA WORKS LANE.

PARK IN THE CARPARK ON THE RIGHT NEXT TO BARNSTONE COUNTRY CLUB.
NO PARKING ON THE SIDE OF THE ROAD, LARGE CONSTRUCTION TRAFFIC USE THE ROADS BETWEEN
LAFARGE CEMENT WORKS AND COACH GAP LANE

## **A52 from Nottingham**

Take the A52 towards Radcliffe and Bingham.

Go along the dual carriage way from Gamston round about for approx. 1.7 miles, past the petrol station and prepare to turn right at the traffic lights towards Cotgrave, Stragglethorpe and Cropwell Bishop

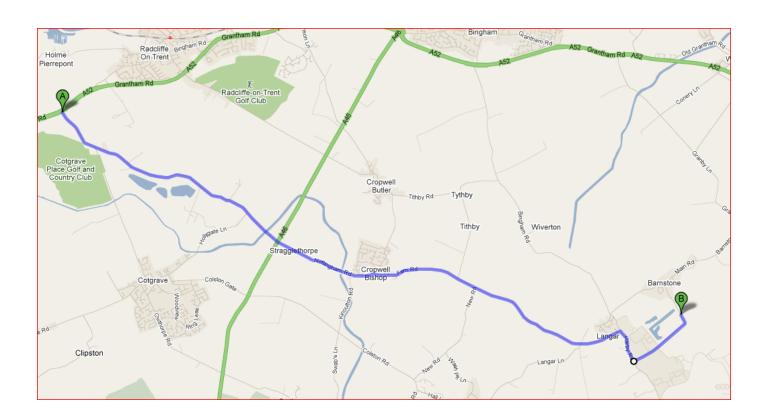
On the B Road, do not turn right to Cotgrave; instead follow the B road for around 7 miles through Cropwell Bishop to Langar

At the T junction in Langar, turn right.

As you leave Langar, turn left onto Coach Gap Lane, towards the Wildflower Farm.

Follow this road past the buildings for just over ½ mile, and follow the road to the left. **Beware of the speed bumps** 

Belvoir Archers shooting field will be on your left just before Lafarge Cement Works.



# THERE IS NO ACCESS TO BELVOIR ARCHERS FROM BARNSTONE VIA WORKS LANE.

PARK IN THE CARPARK ON THE RIGHT NEXT TO BARNSTONE COUNTRY CLUB.
NO PARKING ON THE SIDE OF THE ROAD, LARGE CONSTRUCTION TRAFFIC USE THE ROADS BETWEEN
LAFARGE CEMENT WORKS AND COACH GAP LANE

#### **A46 from Leicester**

Turn off the A46 at the Stragglethorpe / Cropwell Bishop Junction

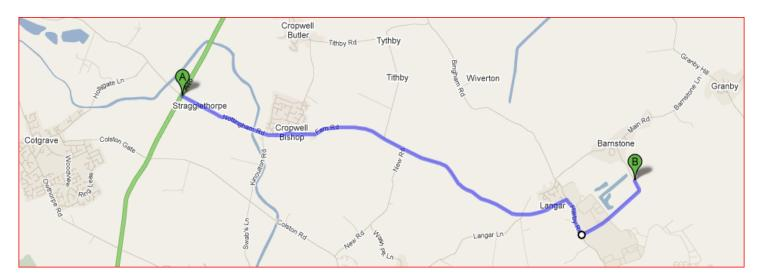
Follow the B road through Cropwell Bishop to Langar – Approx. 4 miles

At the T junction in Langar, turn right.

As you leave Langar, turn left onto Coach Gap Lane, towards the Wildflower Farm.

Follow this road past the buildings for just over ½ mile, and follow the road to the left. **Beware of the speed bumps** 

Belvoir Archers shooting field will be on your left just before Lafarge Cement Works.



THERE IS NO ACCESS TO BELVOIR ARCHERS FROM BARNSTONE VIA WORKS LANE.